Snug Harbor Resiliency Plan

Joint Meeting of the Board of Selectmen and Planning Board January 13, 2020.





Snug Harbor Resiliency Plan

Photo: marinas.com

Snug Harbor Resiliency Plan

Agenda

- Overview of the Project
- Defining the Problem
- Defining Potential Solutions
- Summary of Public Engagement Response
- Snug Harbor Resiliency Plan



Snug Harbor Resiliency Plan

Introductions





MAPC Staff

Darci Schofield

Senior Environmental Planner



Josh Fiala AICP AIA LEED AP

Principal Planner



Christian Brandt

Community Engagement Coordinator

<u>Town of Duxbury Staff</u> Valerie Massard



Director of Planning

Task Force Members

Valerie Massard **Rob Fawcett** JR Kent Chuck Weilbrenner Ned Lawson Ted Lawson Chris Sherman Peter Buttkus Peter Mackin Joe Grady Erin McGough René Read Shawn Dahlen Scott Lambiase Cris Luttazi

Duxbury Town Planner/ Project Manager Sweetser **Bayside Marine** Winsor House Inn, Economic Advisory Committee **Duxbury Bay Maritime School** Duxbury Bay Maritime School Island Creek Oysters Public Works Director/Tree Warden Water and Sewer Superintendent **Duxbury** Conservation **Duxbury Historical Society Duxbury Town Manager Board of Selectmen Building Commissioner/Director Municipal Services** Duxbury Beach Reservation, Inc.

Study Introduction



Photo: Laurie Wenham, Herald News

This study seeks to identify specific and viable long-term solutions to improve the resilience and vitality of Snug Harbor.

Solutions can only be identified if we **clearly define the problem** we are trying to solve. This meeting is a step in the process of defining the problem and choosing solutions.



Pilgrim Church of Duxbury

or Hou<mark>s</mark>e Inn

ashingtor St

Washington S Waterfront Realty Group

Island Creek Oysters War Contraction St

Duxbury, Fishing Charters

Duxbury Bay Maritime School





1

Duxbury Yacht Club Maintenance Shop

Washington St French Memories

Duxbury Yacht Club

Washington St



Long Point Maringon St

Plumfield Ln

Schedule

Task	Year/Month							
		i	2019					
	05	06	07	08	09	10	11	12
Review of Relevant Plans and								
Existing Conditions			 					
Task Force Meetings								
Public Engagement								
Public Survey								
Summary and Analysis of Outreach								
Conceptual Design,								
Recommendations, and Final								
Report								



Snug Harbor Resiliency Plan

- Community Meeting and Board/Committee Presentations
- Community Open House
- Focus Group Meetings

Methodolgy



Snug Harbor Resiliency Plan

Photo: Kelly Russo Facebook

Dantit

DOLLARS.

Community-Based Planning Approach

- Community Outreach and Engagement Plan
- Focus Group Contact List of over 100 individuals
- Outreach to EnVision Duxbury Contacts and Harbormaster Contacts for Public Engagement Opportunities
- Phone Calls, Emails, personal letters, personal communication, friends, networks
- Duxbury Clipper
- PAC TV Presentation of Forum



Snug Harbor Resiliency Plan

Dear Snug Harbor Business,

The Town of Ducbury is working with the Metropolitan Area Planning Council (MAPC) on a Realiscory Plan for Swip Harboch. The goal is to work directly with venotry residents, businesses, and stakeholders to envision Snug Harbor's future-one that is resilient to coastal flooding and sea level rise and preserves the community gathering, recreation, and business space in the Town of Ducbury.

We are hosting a facus group for businesses in Snug Harbor to identify your challenges, interests, and needs for the area and your business as it pertains to access, coastal floading, and sea level rise. Your experience and knowledge is critically important in visioning and protecting Snug Harbor.

Please Join us!

Refreshments will be served.

Darci Schofield

Date: Thursday, September 12, 2019 Location: Duxbury Bay Maritime School Time: 8:30 AM-10 AM

Please RSVP to Christian Brandt, cbrandt@mapc.org or 617-933-0796. We hope you can join us for this important effort to preserve one of Duxbury's greate: assets! Most Sincerely,

> Valerie Massard Duxbury Planning Director



MAPC 50YEARS

Duxbury – Snug Harbor Resiliency Study Community Engagement Plan Draft 2, June 20, 2019

The intention of this community engagement plan is to dearly delineate the purpose of engagement, identify project leads and supports, present a stakeholder analysis, identify resources and opportunities, delineate the scale of engagement, present a plan for materials, and finally form a timeline for implementation. This plan is a living document and will continue to be updated and refined as the study process progresses.

Purpose and Goals of Community Engagement

Purpose

The purpose of the Swig Harbor Resiliency Study is to identify and recommend zoning, incentives, and regulatory approaches for the Swig Harbor area to manage and improve climate resiliency as well as economic, tourist, and recreational vitality in the face of sea level fise and costal storms.

The purpose of the community engagement for this Study is twofold:

- proposed or me commissionly suggestimit to this double junctions, Exchange knowledge between the harbor's business owners, residents, land owners, and other stokeholders and MAPC and town planning staff regarding the nature of the relationship stokeholders have with the harbor.
- Engage stakeholders in crafting a vision with recommendations for the area's long term future by
 exploring common challenges, identifying shared values, and contending with potential trade-offs.

elop a deep understanding of the harbor's current and future challenges so that provide meaningful feedback about what interventions/changes they want to

velop a rich understanding of the current relationship stakeholders have with the

evelop a shared understanding of the Study and support the creation of that address the immediate need for improved resiliency in Snug Harbor while continues to be economically vibrant.

he Study, stakeholders should be informed of the ways they can provide an be involved in the process. There should be a focus on public communication angagement opportunities, lets the specific stakeholders know the Study's current rents, and access relevant information.

Summary of Outreach and Engagement




- 1. Focus Groups with Snug Harbor Stakeholders-27 participants
- 2. Public Forum on November 7, 2019 40 participants
- 3. Public Online Survey-282 responses, 142 Completed



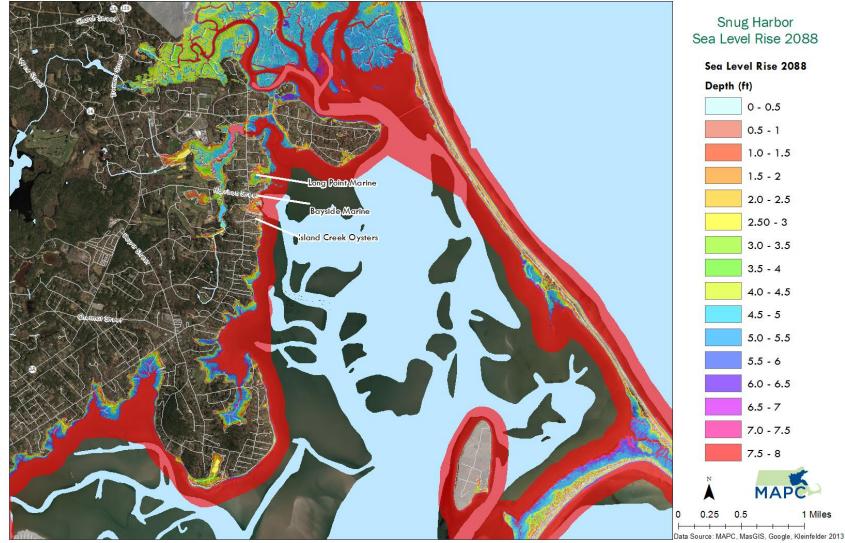
Defining the Problem 6 Photo: papdunesphoto arap

Coastal Storm Flooding Today



Snug Harbor Resiliency Plan

Sea Level Rise Tomorrow

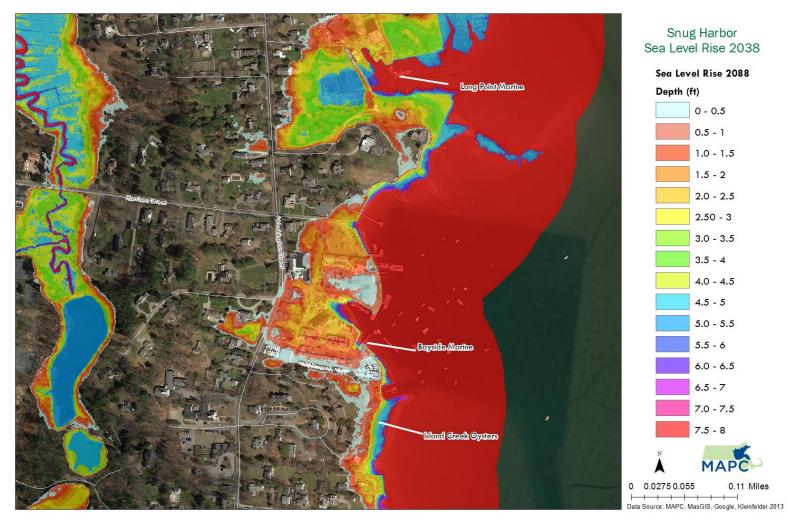






Snug Harbor Resiliency Plan

Sea Level Rise Tomorrow





Data gathering approach

- 1. How urgent do you feel coastal flooding issues are?**
- 2. What works well today in Snug Harbor?
- 3. What is not working well today in Snug Harbor?
- 4. What is most important for the future of Snug Harbor?
- 5. What should be done collectively to protect Snug Harbor? **
- 6. What would you do to protect Snug Harbor? **

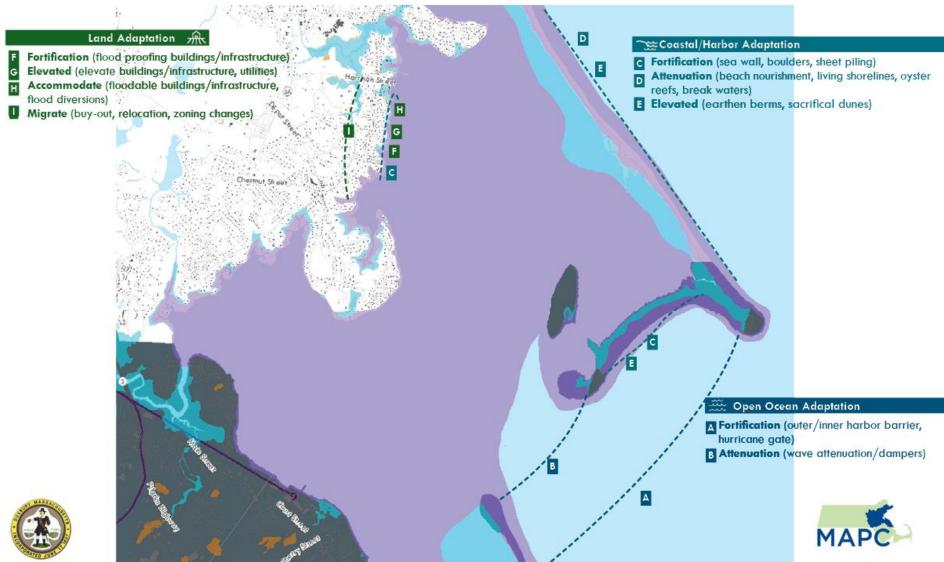
** Multiple choice questions with a range from extremely low – moderate-high

Potential solutions diagram:

Snug Harbor Resiliency Plan

Potential Solutions Inventory

September 2019



Potential solutions approach





Results





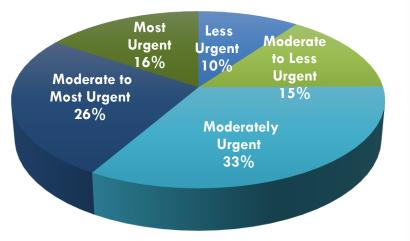
Snug Harbor Resiliency Plan

Photo: Duxbury Bay Maritime School

January 2020

Response: Urgency to Flooding

Urgency of Flooding in Snug Harbor







Snug Harbor Resiliency Plan

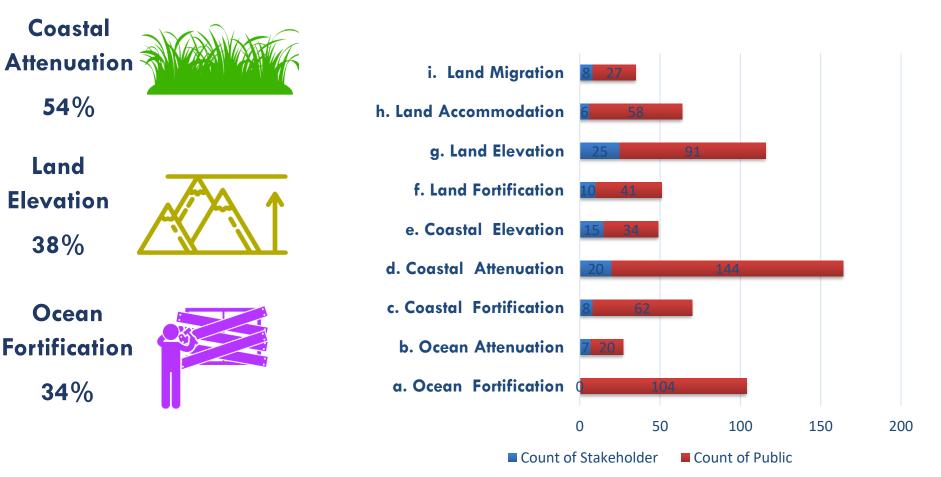
Response: Snug Harbor Strengths and Challenges



Response: What Snug Harbor needs in future



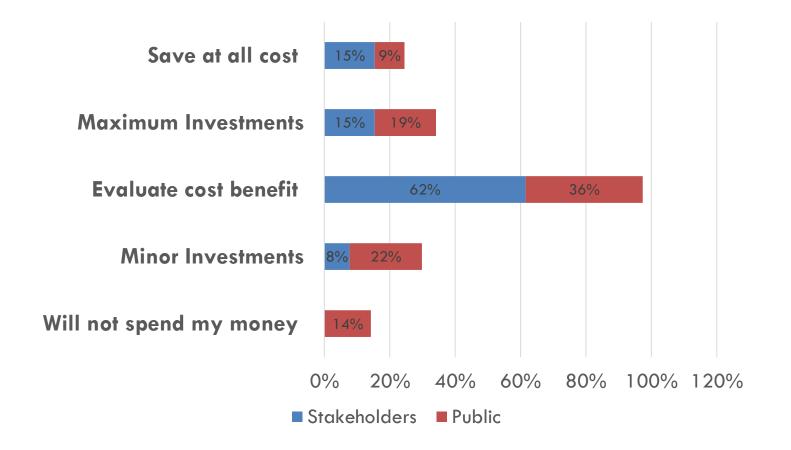
Response: Snug Harbor Solution Preferences





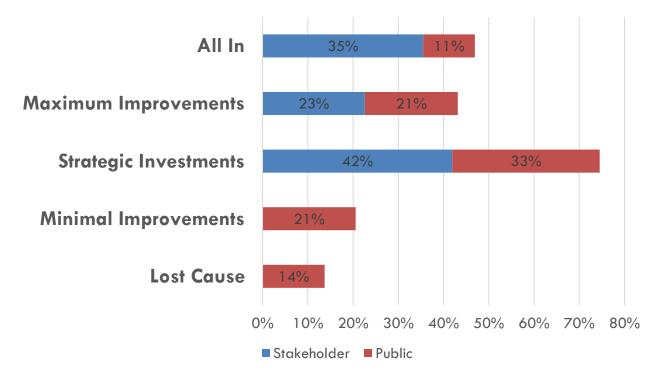
Response: Willingness to pay

Individual Investments

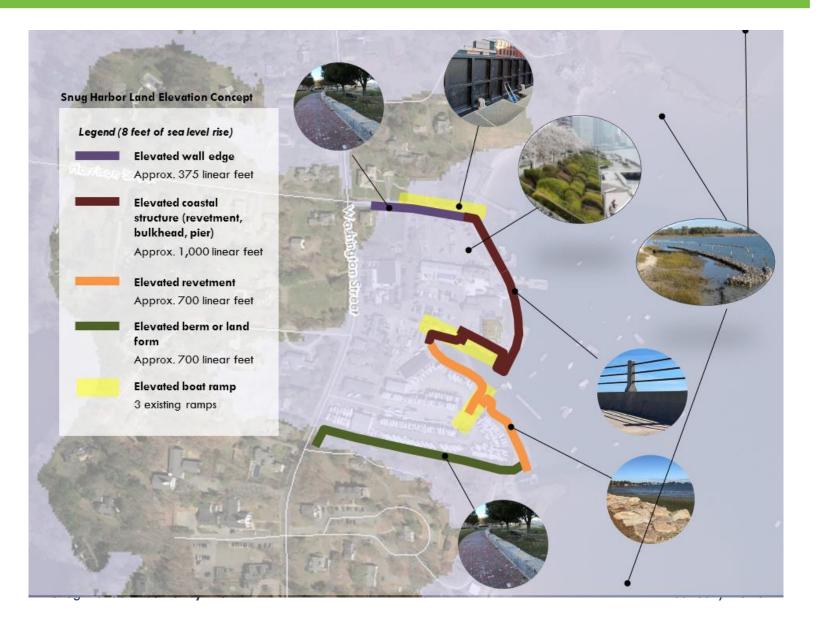


Response: Willingness to pay

Collective Investments



Snug Harbor Resilient Vision



Snug Harbor Resilient Vision



Snug Harbor Resilient Vision

Potential Implementation Approach

For all infrastructure recommendations along the coast and particularly over tidal land and water, the permitting and regulatory context becomes increasingly complex. Compliance with all federal, state, and local laws regulations and permits for proposed activities must be ensured prior to implementation.

Action	Timeframe	Order of Magnitude Construction Cost	Potential Funding/Partners				
Policy/Program Recommendations							
Oyster reef breakwater program	Long term Note: timing would be connected to barrier beach protection. If that protection were compromised in the future, the natural breakwater concept may become more necessary and urgent.	\$1,000 to \$5,000 per linear foot of living shoreline with \$100 per linear foot annual maintenance costs (Source: National Oceanic and Atmospheric Administration (NOAA) Fisheries	U.S. Army Corps of Engineers, The Nature Conservancy, Coastal Zone Management, Municipal Vulnerability Preparedness Action Grant				
Resilient zoning recommendations	Near term	\$15,000 technical assistance to define specific language associated with improved resilience requirements in the district or an effort supported by staff time	MA Downtown Initiative, MVP Program, MAPC Technical Assistance, town funding, MA EEA Planning Grant.				
Commercial boat launch	Near term	Staff time to open dialogue, identify partners, and institute fees.	Town funding, private funding				
Remote parking with valet service			Staff Time to work with businesses to implement, private funding.				
Infrastructure Recommendations							

Snug Harbor Resiliency Plan

Next Steps:

- 1. Complete WHG Study.
- 2. Understand highest and most immediate priorities for resilience.
- 3. MAPC assist town with implementation

Question, comments? Contact: Darci Schofield, MAPC, <u>dschofield@mapc.org</u> Josh Fiala, MAPC, <u>ifiala@mapc.org</u>

